CURRENT GEOMORPHOLOGICAL PROCESSES IN THE SOUTH OF GUTÂI MOUNTAINS

D. ANDRON¹, I.A. IRIMUŞ¹

ABSTRACT. – Current Geomorphological Processes in the South of Gutâi Mountains. The current geomorphological processes that are highly aggressive in the south of Gutâi Mountains have been identified during onsite visits carried out between 2014 and 2017. The analysis on the landscape impact has been carried out by using GIS methodology. The pluvio-denudation mainly occurrs within the areas unraveled by the topsoil of the piedmont. The linear erosion is located within areas with a suitable slope for such processes and with a lithology that would allow their development (clay and sandy clay). Taking into account the elevated aspect of volcanic morphostructures, they resulted in the concurrence of the gravity processes as follows: collapsing and rolling, together with a pseudo-soil-flowing area located within the upper section of Şatra Massif. An original aspect of this is the identification of suffosion processes, as represented by a series of five suffosion cones placed on one alignment, and joined through a suffosion channel.

Keywords: Şatra, current processes, suffosion, linear erosion.

1. INTRODUCTION

The area is located south of Gutâi Mountains, at the contact between Maramureş Carpathians and Bukovina (north side) and Lăpuş Depression (south side). A series of volcanic structures like: Şatra, Măgura and Măgurița single themselves out within this area. Around Şatra volcanic neck, a piedmont has developed and bears its name, i.e. Şatra Piedmont. In order to have a big picture of this entire area, a map has been drawn to locate the site against the neighboring morphological units (Fig. 1) (G. Posea, 1957, 1962, 2005).

¹ "Babeş-Bolyai" University, Faculty of Geography, 5-7 Clinicilor Street, Cluj-Napoca, Romania, e-mails: danutandron93@gmail.com, irimus@geografie.ubbcluj.ro

The current geomorphological processes receive a scientific value within the territorial development and the capitalization of farming lands. The high dynamics of such processes may result in the occurrence of geomorphological hazards. Some farming lands have been identified as being impacted by linear erosion, as well as by some landslides. The occurrence of such processes, i.e. the landslides, has resulted in an impact on the strength structure of some of the houses in Ciocotiş village, located west of Şatra Piedmont.

The results secured after this research have been sent to local authorities in this area, so as to make them aware of the geomorphological hazards existing in this area, as well as to allow them to find the appropriate measures to stop such processes, and to develop the impacted areas.

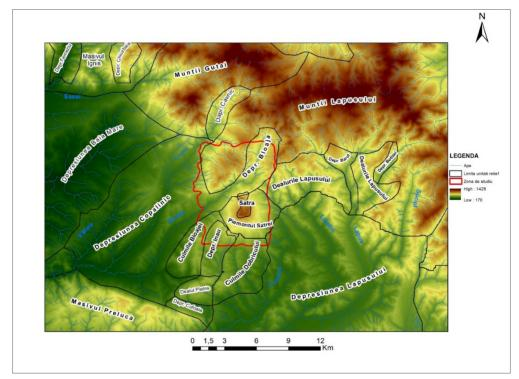


Fig.1. Location map

2. MATERIALS AND METHODS

The used methods consisted of identifying the areas with geomorphological processes and mapping such areas on survey maps (in the field) and on ortho-photo plans (in laboratory). We have prepared the preliminary databases based on the mapping information, GPS measurements and geomorphometric maps. The latter ones have been inferred from the DEM created from the contour lines vectorized on the 1:25000 survey map. All these operations conducted to draw the geomorphometric maps have been based on the use of Arc Map 10.2.2. by applying the methods described by Ioan Aurel Irimuş et al. in different specific papers (I. A. Irimuş, 1997; I. A. Irimuş et al, 2005).

Data validation has been carried out by following the evolution of each geomorphological parameter occurring on the geomorphometric maps. The final results have been summarized on a geomorphological map where all morphodynamic processes of Şatra Massif are presented, together with the accompanying piedmont.

3. RESULTS AND DISCUSSION

3.1. Pluviodenudation

The areas where pluviodenudation occurs through the hit and splash process are mainly overlapping areas impacted by linear erosion, where the land has no topsoil. The process is almost completely stopped in areas where grass is present. The areas impacted by the pluviodenudation are south, east and west of Şatra Piedmont, which represents a major area with farming lands for the neighbouring villages. A large quantity of solid material ran off land surfaces that are exposed after removing topsoils, subsequently taken by the surface landslide (I. A. Irimuş & J. Szilagyi, 2017). The forest roads are also impacted due to the fact that they are improperly developed. The road material consists of dirt, clay and sandy clay that are prone to be impacted by pluviodenudation actions (V. Tufescu, 1966). Excessive grazing of livestock from neighbouring villages results in a drastic reduction of the vegetal topsoil within many areas, and that is supporting the erosion by rainfall.

3.2. Linear erosion processes

In some areas, the runoffs are concentrated in small flash floods that result in the occurrence of linear erosion processes. The factors leading to the occurrence and development of such linear erosion are: lithology, slope aspect, slope inclination and man-made factors (Maria Rădoane et al, 1999; M. Vanmaercke et al, 2016; I. Ioniță, 2011; Petronela Chelaru & I. Ioniță, 2013).

The values of these factors are within the limits established by the specific literature, as set forth above. Following on site investigation conducted between October 2015 and May 2016, several areas with channels and ravines

have been identified. These are located on the slopes of Şatra Piedmont oriented from north to east and south to west. The lithology consists of clay and sandy clay (M. Borcoş et al, 1980). The inclination of these slopes is comprised between 10⁰-25⁰. The man-made actions are added to such factors. They consist of: removal of grass, land clearing, plain and forest road constructions, use of non-compliant farming methods. In the case of several farming lands, the ploughing has been performed perpendicularly on the contour lines.

All areas with channels and ravines have been located with the help of GPS device, measured with the measurement tape (length, depth, width), mapped, and drawn on the field notebook. Figure 2a presents a ravine identified south-west of the piedmont. This ravine has 35 m in length, 1.65 m in depth (on average) and is 2.5-3 m wide.



Fig. 2a. Ravine in southwest piedmont

Fig. 2b. Linear erosion processes on forest roads

Another activity observed during field visits consists of dragging logs from wooded areas with the help of forestry tractors. Such practice creates large channels on the land and therefore supports the development of linear erosion (Fig. 2b).

3.3. Gravitational processes

3.3.1. Collapses and rolling

Such processes have been located on the western, south-western, and north-western slopes of Şatra Massif, as well as within Măgura and Măgurița Massifs. The factors that allow such processes are the weather related events (freeze-thaw), earthquakes of low intensity and gravity (J. S. Moquet, 2014; G. Posea, 2005; Maria Rădoane et al, 2001).

CURRENT GEOMORPHOLOGICAL PROCESSES IN THE SOUTH OF GUTÂI MOUNTAINS

I. A. Irimuş (1993) established that disaggregation processes occur in most of volcanic necks (as it is the case of Şatra) or of the structural buttes, and rock debris trails are formed. Figures 3a and 3b present the rolled disaggregated material at different sizes.

The steep slope, the presence of exposed volcanic rocks (basalt andesites and hyalodacites), as well as the presence of disaggregation processes, like freeze-thaw within Şatra Massif and within Măgura and Măgurița Massifs, resulted in the occurrence of collapses and rollings (Maria Jurje et al, 2013; M. Kovacs & Alexandrina Fulop, 2003; T. Minghiraș et al, 2015). Due to the presence of such processes, we have identified a trail of rock debris, with loose rock blocks, at the base of the slope on the south-western side of Şatra. Walking in this area was difficult due to the fact that boulders and rocks were rolling upon the smallest movement.



Fig 3a. Small dacit fragments from the scree

Fig 3b. Scree

3.3.2. Suffosion

This process has been identified on the south-western side of Şatra Massif, within the piedmont. It consists of five suffosion cones of different sizes, connected to one another through a suffosion channel.

Mostly, this process occurs and develops within loess rocks. Numeorus current papers proved that this process can also occur within other rocks, as for instance sandy clay like the ones in Şatra Piedmont (M. Maknoon & T. F. Mahdi, 2010; D. Marot et al, 2014; D. Marot, Y. Sail & L. Sibille, 2012). The slope is between 5^o and 25^o, the suffosion acting on lands with an inclination lower than 30^o (Maria Rădoane et al, 2001).

At the end of October 2015, we have identified five suffosion cones of different sizes connected to one another through a suffosion channel extending from cone no. 5 to cone no. 1. These are present on a clearly established alignment on a length of about 40 m. We have recorded several GPS locations with a Garmin GPS device so as to establish their geographical position. The next step was to map all these and to perform length, width and depth measurements, which have been summarized in table 1 and figure 4.

	Cone 1	Cone 2	Cone 3	Cone 4	Cone 5
Length	7 m	7 m	4 m	4 m	1.5 m
Width	4 m	3 m	2 m	2.5 m	1 m
Depth	0.7 m	1.3 m	0.5 m	0.5 m	0.2 m
Altitude	722.74 m	723.32 m	724.04 m	726.05 m	728.85 m

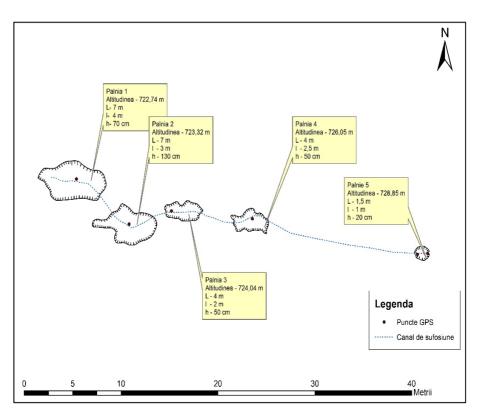


Fig. 4. Sketch of suffosion cones



Fig. 5. Incipient cone

The presence of the hole of the suffosion channel has been identified with all 5 suffosion cones. A new cone has been identified between cones no. 4 and no. 5. but it is in its initial formation stage, being the size of a boot (fig. 5). The suffosion channel presents variable dimensions, larger within the cavity of the suffosion cone. The route has been drawn intuitively based on a line that connects the centers of the cones. We

should mention the fact that three out of five cones present vegetation associated with hazelnut trees.

3.3.3. Pseudosolifluction

Another form has been identified following the field visit and is included in the gravity processes and cryonival processes, i.e. pseudosolifluction. The presence of such process on the south-western side of Şatra is strengthen by the previous investigations (A. L. Washburn, 1973; H. French, 2003; G. Murătoreanu & I. Ipingău, 2007; J. G. Anderson, 1906; Maria Rădoane et al, 2001).

The first parameter, required for such process to occur, is thawed soil. The soil must be loose enough and the clay must be specific. After analyzing the geological map, it results that the area with psudo-solifluction overlaps a layer of sands, pebbles and red clay (M. Borcoş et al, 1980).

Another factor supporting the pseudo-solifluction is the freeze - thaw interchange, which is intensified within this area especially during the transition season, i.e. spring. A less important impact is presented by the sudden thermal alternations between night and day.

A conclusive clue associated with the presence of pseudosolifluctions are the formicaries covered with grass (Fig. 6 a, b), which have been identified in a small clearing without trees. These are known in the Romanian specific literature as "marghile" (quagmire - a boggy area). They can be formed provided that the inclination is poor. They have been identified within areas where the slope has an inclination comprised between 3.5° and 10°. In order to present their actual size, the pictures were taken with two different reference points: a mobile phone (fig .7) and an individual (Fig. 6).

D. ANDRON, I.A. IRIMUŞ



Fig. 6. Formicaries (photo: Andron Dănuț)



Fig. 7. Dimension of the formicaries (photo: Andron Dănuț)

3.4. Man-made processes

Şatra Massif presents several works related to the development of land so as to become a farming land. These have been identified mainly within the eastern side of the Massif, within Ciocotiş village area (Fig. 8a). The logging activity developed on the wooded areas of the slopes, due to log dragging (skidding) along the slopes, has resulted in the production of small channels in the land, which on their turn support the occurrence and development of linear erosion events (I. Mac, 2003).

CURRENT GEOMORPHOLOGICAL PROCESSES IN THE SOUTH OF GUTÂI MOUNTAINS

Another landform resulted due to the man-made actions is the presence of an artificial lake, located 50 m away from Şatra Monastery (Fig. 8b). This was probably created for supplying this monastic settlement with water.



Fig 8a. Agricultural terraces

Fig 8b. Artificial lake

4. CONCLUSIONS

Şatra Massif and its adjacent volcanic peaks present an elevated dynamics of the geomorphological processes. Following field visits, the resulting forms have been located, mapped and described. The linear and suffosion processes have been identified on the sunny and semi-sunny slopes of the Şatra Piedmont. On the shadow and semi-shadow slopes of the Piedmont, and following physical disaggregation, debris rock trails have been formed, with loose boulders and rocks, and a pseudo-solifluction area has been identified within the upper side of Şatra.

The results have been disseminated to local authorities so as to make them aware of the geomorphological hazards associated with their farming lands and houses, as well as to allow them to enforce mitigation and measures for stopping such geomorphological processes.

D. ANDRON, I.A. IRIMUŞ

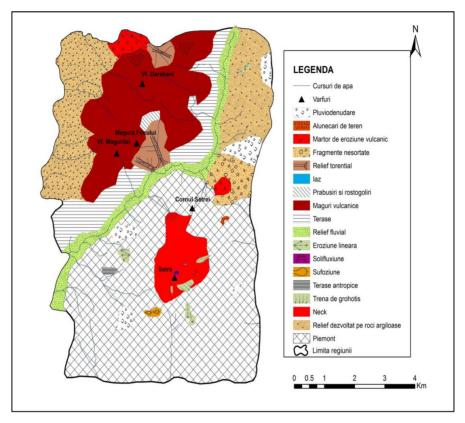


Fig. 9. Geomorphological map

REFERENCES

- 1. Anderson, J.G. (1906), *Solifluction, a Component of Subaerial Denudation*, The Journal of Geology, Vol.1, No 2, pp 91-112, accessed online on 2.12.2015 *http://www.jstor.org/stable/30055592*
- Benamar, A., Bennabi, A. (2014), Assessment of suffusion susceptibility of soils a British dam, Proceedings of the 7th International Conference on Scour and Erosion, Perth, Australia, 2-4 December 2014, accessed online on 19 November 2015, https://books.google.ro/books?id=IVDvBQAAQBAJ&pg=PA222&lpg=PA222&dq=Ex perimental+Parametric+Study+of+Suffusion+and+Backward+Erosion&source=bl& ots=5hDjBuFfC8&sig=8yEl3ypRBMbx6jWhXcw9b2oVTY&hl=ro&sa=X&ved=0CEIQ6AEwBWoVChMIxZmWm6mayQIVgzYaCh1ZJgt7#v =onepage&q=suffusion&f=false

CURRENT GEOMORPHOLOGICAL PROCESSES IN THE SOUTH OF GUTÂI MOUNTAINS

- 3. Borcoș, M., Săndulescu, M., Stan, N., Peltz, S., Marinescu, F., Țicleanu, N. (1980), *Harta geologică scara 1:50000, foaia Cavnic*, Institutul de Geologie și Geofizică, București.
- 4. Chelaru, Petronela, Ioniță, I. (2013), Land degradation processes in the upper catchment of Crasna River, Lucrările Seminarului Geografic "Dimitrie Cantemir", no. 35, Iași.
- 5. French, H. (2003), *The development of periglacial geomorphology: 1-up to 1965,* Permafrost and Periglacial Processes, John Wiley & Sons, 14, p. 29-60.
- 6. Ioniță, I. (2011), *The human impact on soil erosion and gulling in the Moldavian Plateau, Romania,* Landform Analysis, Vol. 17, p. 71-73, Katowice.
- 7. Irimuş, A.I. (1993), Procesele geomorfologice actuale din perimentrul structurilor vulcanice ale Munceilor Băii de Arieș, Studia Universitatis UBB, Geographia, 38, 2, Cluj-Napoca.
- 8. Irimuș, I.A. (1997), *Cartografiere geomorfologi*că, Editura Focul Viu, Cluj-Napoca.
- 9. Irimuş, I.A., Vescan, I., Man, T. (2005), *Tehnici de cartografiere. Monitoring şi analiză GIS*, Editura Casa Cărții de Știință, Cluj-Napoca.
- 10. Irimuş, I.A., Szilagyi, J. (2017), *Geomorphological hazards from the Reghin Hills with risk potential*, Riscuri şi Catastrofe, nr. XVI, vol. 20, no. 1/2017, Cluj-Napoca.
- 11. Jurje, Maria, Ionescu, Corina, Hoeck, V., Kovacs, M. (2013), *Geochemestry of Neogene quarts andesites from the Oaş and Gutâi Mountains, Eastern Carpathian (Romania); a complex magma genesis*, Springer, Vol. 108, p. 13-32, Wien.
- 12. Kovacs, M., Fulop, Alexandrina (2003), *Neogene volcanism in Gutâi Mts. (Eastern Carpathians), a review,* Studia Universitatis Babes-Bolyai, Geologia, XLVII, 1, 2003, p. 3-16.
- 13. Mac, I. (2003), *Știința mediului*, Editura Europontic, Cluj-Napoca.
- 14. Maknoon, M., Mahdi, T. F., (2010), *Exprimental investigation into embankment external suffusion*, Natural Hazards (Springer), no. 54, issue 3, pp. 749-763, accessed online on 18 November 2015, *http://link.springer.com/article/10.1007%2Fs11069-010-9501-1*
- 15. Moquet, J.S., et al (2014), *Comparison between silicate weathering and physical erosion rate in Andean basin of the Amazon river*, Procedia Earth and Planetary Science 10/2014, p. 275 279
- 16. Marot, D., Sail, Y., Sibille, L. (2012), *Effects of loading history and size-scale in suffusion process in granular matter*, ICSE6 no.72, Paris-August 27-31, accessed online on 19 November 2015.
- 17. Marot, D., Rochim, A., Nguyen, H.H., Bendhamane, F., Sibille, L. (2014), Systematic methodology for characterization of suffusion sensibility, Proceedings of the 7th International Conference on Scour and Erosion, Perth, Australia, 2-4 December 2014, accessed online on 19 November 2015, https://books.google.ro/books?id=IVDvBQAAQBAJ&pg=PA222&lpg=PA222&dq =Experimental+Parametric+Study+of+Suffusion+and+Backward+Erosion&sour ce=bl&ots=5hDjBuFfC8&sig=8yEl3ypRBMbx6jWhXcw9b2oVTY&hl=ro&sa=X&ved=0CEIQ6AEwBWoVChMIxZmWm6mayQIVgzYaCh1ZJ

D. ANDRON, I.A. IRIMUŞ

- 18. Minghiraş, T., Mureşan, A., Bărbos, A., (2015), *Avenul din Custura Şetrii*, Revista Speomond, 18, 2015, pag. 33-36, București.
- 19. Murătoreanu, G., Ipingău, I. (2007), *Procese și forme crio-nivale în Munții Leaota*, Geovalachica, II-III/2007-2008, Târgoviște.
- 20. Posea, G. (1957a), *Țara Lăpușului. Studiu de geomorfologie*, teză de doctorat, coordonator Prof. Dr. Tiberiu Morariu, Cluj-Napoca.
- 21. Posea, G. (1957b), Raionarea geomorfologică a bazinului Lăpuș cu privire specială asupra zonei depresionare, Cluj-Napoca.
- 22. Posea, G. (1962), *Țara Lăpușului. Studiu de geomorfologie*, Editura Științifică, București.
- 23. Posea, G. (2005), *Geomorfologia României, reliefuri, tipuri, geneză, evoluție, regionare*. Ediția a II-a, Editura Fundației România de Mâine, București.
- 24. Rădoane, Maria, Rădoane, N., Ichim, I., Surdeanu, V. (1999), *Ravenele. Forme, procese și evoluție*, Presa Universitară Clujeană, Cluj-Napoca.
- 25. Rădoane, Maria, Dumitru, D., Ichim, I. (2001), *Geomorfologie Vol II*, Editura Universității din Suceava, Suceava.
- 26. Tufescu, V. (1966), *Modelarea natruală a reliefului și eroziunea accelearată*, Editura Academiei, București.
- 27. Vanmaercke, M., et al (2016), *How fast do gully headcuts retreat?*, Earth-Science Reviews 154/2016, p. 336-355.
- 28. Washburn, A.L. (1973), *Periglaciar processes and environments,* Edward Arnold, London.